

India Meteorological Department (Ministry of Earth Sciences)

BULLETIN NO. 09 (BOB/07/2022)

TIME OF ISSUE: 2200 HOURS IST DATED: 23.10.2022

FROM: INDIA METEOROLOGICAL DEPARTMENT (FAX NO. 24643965/24699216/24623220)

TO: CONTROL ROOM, NDM, MINISTRY OF HOME AFFAIRS (FAX.NO. 23093750)

CONTROL ROOM NDMA (FAX.NO. 26701729)

CABINET SECRETARIAT (FAX.NO.23012284, 23018638)

PS TO HON'BLE MINISTER FOR S & T AND EARTH SCIENCES (FAX NO.23316745)

SECRETARY, MOES (FAX NO. 24629777)

H.Q. (INTEGRATED DEFENCE STAFF AND CDS) (FAX NO. 23005137/23005147)

DIRECTOR GENERAL, DOORDARSHAN (23385843)

DIRECTOR GENERAL, AIR (23421105, 23421219)

PIB MOES (FAX NO. 23389042)

UNI (FAX NO. 23355841)

D.G. NATIONAL DISASTER RESPONSE FORCE (NDRF) (FAX NO. 26105912, 2436 3260)

DIRECTOR, PUNCTUALITY, INDIAN RAILWAYS (FAX NO. 23388503)

CHIEF SECRETARY, ANDAMAN & NICOBAR ISLANDS (FAX NO. 03192-232656)

CHIEF SECRETARY, GOVT. WEST BENGAL (FAX NO. 033-22144328)

CHIEF SECRETARY, GOVT. OF ODISHA (FAX NO. 0674 -2536660)

CHIEF SECRETARY, GOVT. OF ASSAM (FAX NO. 0361-2237200)

CHIEF SECRETARY, GOVT. OF MEGHALAYA (FAX NO. 0364-2225978)

CHIEF SECRETARY, GOVT. OF NAGALAND (FAX NO. 0370-2270057)

CHIEF SECRETARY, GOVT. OF MIZORAM (FAX NO. 0389 2322745)

CHIEF SECRETARY, GOVT. OF MANIPUR (FAX NO. NA)

CHIEF SECRETARY, GOVT. OF TRIPURA (FAX NO. 0381-2414013/ 2351122)

CHIED SECRETARY, GOVT. OF ARUNACHAL PRADESH (FAX NO. 0360-2212466, 2215719)

CHIEF SECRETARY, GOVT. OF ANDHRA PRADESH (FAX NO. 0863-2441029, 08645-246600)

CHIEF SECRETARY, GOVT. OF TAMIL NADU (FAX NO. 044-25672304)

CHIEF SECRETARY, GOVT. OF PUDUCHERRY (FAX NO. 0413-2337575, 2334145)

Subject: Cyclonic Storm "SITRANG" (pronounced as "Si-Trang") over westcentral & adjoining eastcentral Bay of Bengal (Cyclone Warning for West Bengal coast: Orange Message)

The cyclonic storm "SITRANG" pronounced as "Si-Trang" over westcentral & adjoining eastcentral Bay of Bengal moved nearly northwards with a speed of 10 kmph during past 06 hours and lay centered at 2030 hours IST of today, the 23rd October over the same region near latitude 16.6°N and longitude 88.1°E, about 740 km northwest of Port Blair, 560 km south of Sagar Island and 720 km south-southwest of Barisal (Bangladesh).

It is very likely to move north-northeastwards, intensify further into a severe cyclonic storm tomorrow, the 24th October. Continuing to move north-northeastwards thereafter, it is very likely to cross Bangladesh coast between Tinkona Island and Sandwip close to Barisal around 25th October early morning.

Forecast track and intensity are given below:

Date/Time(IST)	Position (Lat. ⁰ N/ long. ⁰ E)	Maximum sustained surface wind speed (Kmph)	Category of cyclonic disturbance
		. , , ,	
23.10.22/2030	16.6/88.1	60-70 gusting to 80	Cyclonic Storm
23.10.22/2330	17.2/88.2	70-80 gusting to 90	Cyclonic Storm
24.10.22/0530	18.2/88.6	80-90 gusting to 100	Cyclonic Storm
24.10.22/1130	19.4/89.1	85-95 gusting to 105	Severe Cyclonic Storm
24.10.22/1730	20.7/89.7	90-100 gusting to 110	Severe Cyclonic Storm
25.10.22/0530	22.2/90.5	85-95 gusting to 105	Severe Cyclonic Storm
25.10.22/1730	23.8/91.5	45-55 gusting to 65	Depression
26.10.22/0530	25.6/92.7	25-35 gusting to 45	Well Marked Low
			Pressure Area

Warnings:

(i) Rainfall (warning graphics enclosed)

Odisha: Light to moderate rainfall at many places likely over coastal districts of Odisha on 23rd and light to moderate rainfall with isolated **heavy rainfall** likely over the same region on 24th and isolated **heavy rainfall** over north coastal Odisha districts on 25th October.

West Bengal: Light to moderate rainfall at a few places with isolated heavy rainfall likely over coastal districts (South & North 24 Parganas and East & adjoining East Medinipur) of West Bengal on 23rd. Light to moderate rainfall at most places with isolated **heavy to very heavy rainfall** is likely over coastal districts of West Bengal (South & North Parganas, East & adjoining West Medinipur) on 24th October. Light to moderate rainfall at many with isolated **heavy to very heavy rainfall** is likely over coastal districts (South & North Parganas and Nadia) of West Bengal on 25th October.

Northeastern States:

Light to moderate rainfall at most places with heavy to very heavy rainfall at isolated places is likely over north Assam, Arunachal Pradesh, Nagaland, Manipur, heavy to Extremely heavy rainfall is likely over South Assam, East Meghalaya, Mizoram, & Tripura on 24th October. Light to moderate rainfall at most places with isolated heavy to very heavy rainfall is likely over the same region on 25th and isolated heavy rainfall is likely over Arunachal Pradesh, northeast Assam and Nagaland on 26th October.

(ii) Wind warning:

23rd October: Gale wind speed reaching 60-70 kmph gusting to 80 kmph is prevailing over westcentral and adjoining eastcentral & southeast Bay of Bengal. It would gradually increase becoming gale wind speed reaching 70-80 kmph gusting to 90 kmph over the same region during night of 23rd. Squally wind speed reaching 35-45 kmph gusting to 55 kmph is very likely along & off Odisha and West Bengal coasts and Andaman Islands and adjoining north Andaman Sea.

24th October: Gale wind speed reaching 80-90 kmph gusting to 100 kmph is likely over westcentral and adjoining areas of eastcentral & north Bay of Bengal. It would gradually increase becoming 90-100 kmph gusting to 110 kmph over the same region from 24th evening till 25th morning. Squally wind speed reaching 40-50 kmph gusting to 60 kmph is very likely along & off Odisha and West Bengal coasts. It would gradually increase becoming 60-80 kmph gusting to 90 kmph along and off West Bengal coast and 50-60 kmph gusting to 70 kmph along

and off north Odisha coast from evening. Squally wind speed reaching 40-50 kmph gusting to 60 kmph is likely over Mizoram & Tripura.

25th October: Gale wind speed reaching 85-95 kmph gusting to 105 kmph is likely over north Bay of Bengal and along & off Bangladesh coast; 70-90 kmph gusting to 100 kmph likely along & off 24 Parganas District and 60-70 kmph gusting to 80 kmph along & off east Medinipur district off West Bengal coast till morning. It would gradually decrease becoming 45-55 kmph gusting to 65 kmph over coastal areas of Bangladesh after evening.

Squally wind speed reaching 45-55 gusting to 65 kmph is likely along and off Balasore district & 40-50 kmph gusting to 60 kmph along & off remaining north coastal districts of Odisha in the morning.

Squally wind speed reaching 50-60 kmph gusting to 70 kmph is likely over Tripura and 45-55 kmph gusting to 65 kmph is likely over Mizoram, south Assam and adjoining east Meghalaya & Manipur.

(iii) Sea condition

23rd October: Very rough over central & adjoining southeast Bay of Bengal from morning. It would become **high** from evening over central Bay of Bengal roughly along & off Odisha-West Bengal-Bangladesh coasts.

24th **October: High** over westcentral and adjoining eastcentral & north Bay of Bengal; **Rough to very rough** along & off Odisha-West Bengal-Bangladesh coasts and would become **high to very high** from 24th evening along and off West Bengal-Bangladesh coasts.

25th **October: High to very high** over north Bay of Bengal along & off Bangladesh-West Bengal coasts in the morning and improve gradually from noon.

(iv) Storm Surge Warning (warning graphics enclosed)

- (I) Tidal wave of about 2.0 m height above astronomical tide is likely to inundate low lying areas of Bangladesh coast near the landfall area around the time of landfall.
- (ii) Tidal wave of about 1.0 m height above astronomical tide is likely to inundate low lying areas of West Bengal (North & South 24 Parganas) around the time of landfall.

(v) Fishermen Warning (warning graphics enclosed)

Fishermen are advised not to venture into central Bay of Bengal on 23rd and 24th, north & adjoining central Bay of Bengal on 24th and 25th October, 2022.

Fishermen are advised not to venture into Sea along and off Odisha, West Bengal & Bangladesh coasts during 23rd to 25th October. Fishermen out at sea are advised to return to the coast.

(vi) Damage expected over coastal districts of West Bengal (South and North 24 Parganas and East Mednipur)

- Damage to thatched huts.
- Damage to power and communication lines due to breaking of branches.
- Major damage to Kutcha and minor damage to Pucca roads.
- Damage to paddy crops, banana, papaya trees and orchards.
- > Sea water inundation in low lying areas after erosion of Kutcha embankments

(vii) Damage expected over Tripura, Mizoram, East Meghalaya, Manipur and South Assam

Damage to standing crops including agricultural and horticultural crops due to heavy rain and squally winds

- > Breaking of tree branches and uprooting of small tress like drumsticks, banana and papaya trees
- > Inundation/localized flooding in low lying areas due to heavy rains
- Localised landslides/ mudslides/ mud slips/ mud sink possibility due to heavy rain
- Traffic may be disrupted due to poor visibility in association with heavy rain
- Vulnerable structures like hoardings, tents and display boards may be damaged

(viii) Action suggested for West Bengal

- Total suspension of fishing operations.
- People to remain in safe places.

(ix) Action suggested for Tripura, Mizoram, East Meghalaya, Manipur and South Assam

- People are advised to be cautious while going outside
- Regulate traffic
- People should not move nearby to vulnerable structures

(viii) Advisory for On-shore and Off-shore Installations

Regulation of offshore activities from 23rd over central and North Bay of Bengal till 25th and over Andaman Sea till 23rd. Suspension of off-shore activities during 24th to 25th October along and off Odisha and West Bengal coasts.

The system is under continuous surveillance and the next message will be issued at 0230 hours IST of tomorrow, the 24th October, 2022.

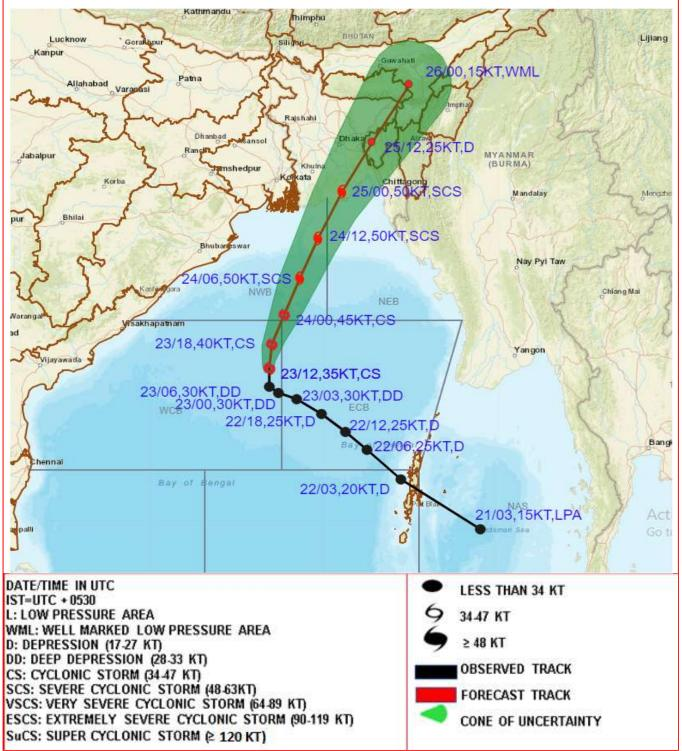
(A.K. Das) Scientist- E, Cyclone Warning Division, New Delhi

Copy to: ACWC Kolkata/ ACWC Chennai/ CWC Bhubaneswar/CWCVisakhapatnam/MO Port Blair

LEGEND: Heavy Rainfall: 64.5 to 115.5mm, Very Heavy Rainfall: 115.6 to 204.4mm Most Places: more than 76% of total stations, Isolated Places: Less than 25% of total

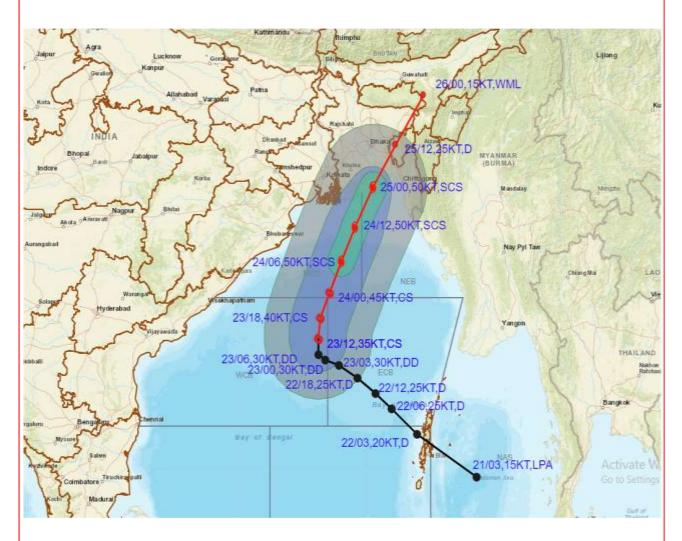


OBSERVED AND FORECAST TRACK ALONGWITH CONE OF UNCERTAINTY OF CYCLONIC STORM SITRANG OVER WESTCENTRAL AND ADJOINING EASTCENTRAL BAY OF BENGAL BASED ON 1200 UTC OF 23rd OCTOBER, 2022





OBSERVED AND FORECAST TRACK ALONGWITH QUADRANT WIND DISTRIBUTION OF CYCLONIC STORM SITRANG OVER WESTCENTRAL AND ADJOINING EASTCENTRAL BAY OF BENGAL BASED ON 1200 UTC OF 23rd OCTOBER, 2022



DATE/TIME IN UTC IST=UTC + 0530

L: LOW PRESSURE AREA

WML: WELL MARKED LOW PRESSURE AREA

D: DEPRESSION (17-27 KT)

DD: DEEP DEPRESSION (28-33 KT) CS: CYCLONIC STORM (34-47 KT)

SCS: SEVERE CYCLONIC STORM (48-63KT)

VSCS: VERY SEVERE CYCLONIC STORM (64-89 KT)

ESCS: EXTREMELY SEVERE CYCLONIC STORM (90-119 KT)

Sucs: SUPER CYCLONIC STORM (≥20 KT)

LESS THAN 34 KT

34-47 KT

≥ 48 KT

OBSERVED TRACK FORECAST TRACK

CONE OF UNCERTAINTY

AREA OF MAXIMUM SUSTAINED WIND SPEED:

28-33 KT (52-61 KMPH) 34-49 KT (62-91 KMPH)

50-63 KT (92-117 KMPH)

≥ 64 KT (≥118 KMPH)

IMPACT OVER THE SEA

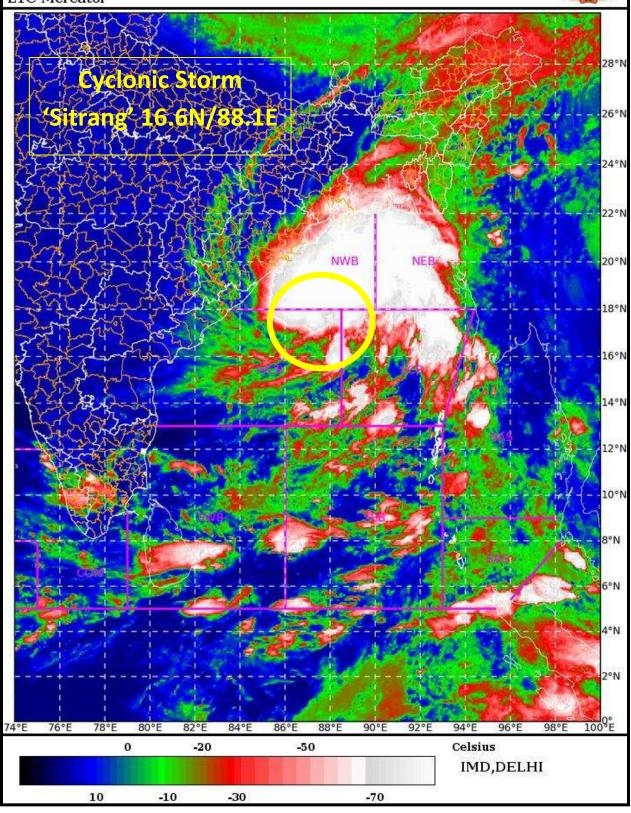
MSW (knot/kmph)	Impact	Action
28-33 (52-61)	Very rough seas	Total suspension of fishing operations
34-49 (62-91)	High to very high seas	Total suspension of fishing operations
50-63 (92-117)	Very high seas	Total suspension of fishing operations
≥ 64 (≥118)	Phenomenal	Total suspension of fishing operations

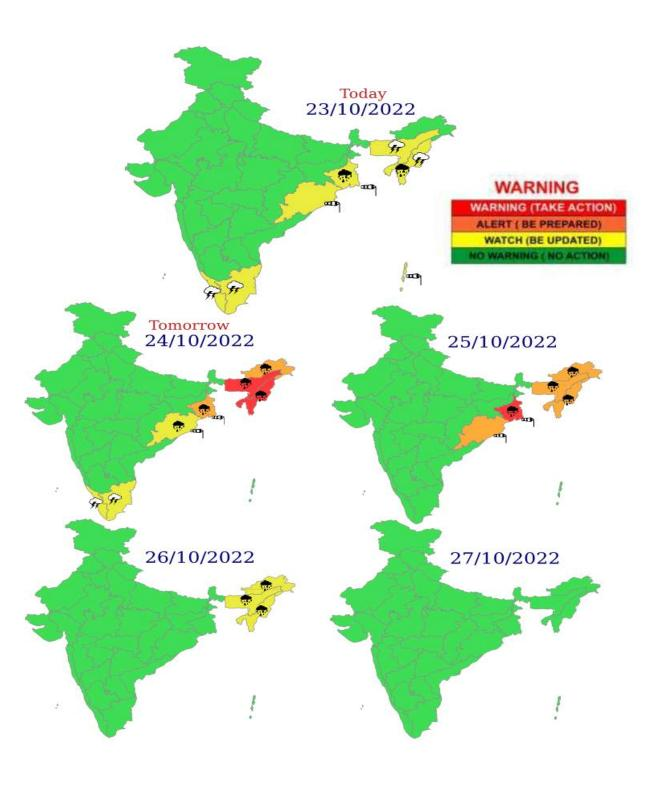
SAT : INSAT-3D IMG IMG_TIR1_TEMP 10.8 um

23-10-2022/(1530 to 1556) GMT 23-10-2022/(2100 to 2126) IST



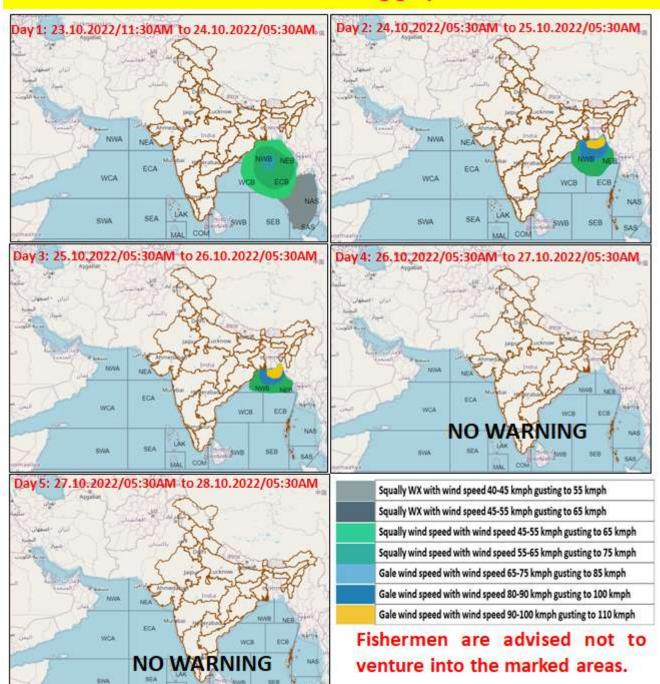
L1C Mercator

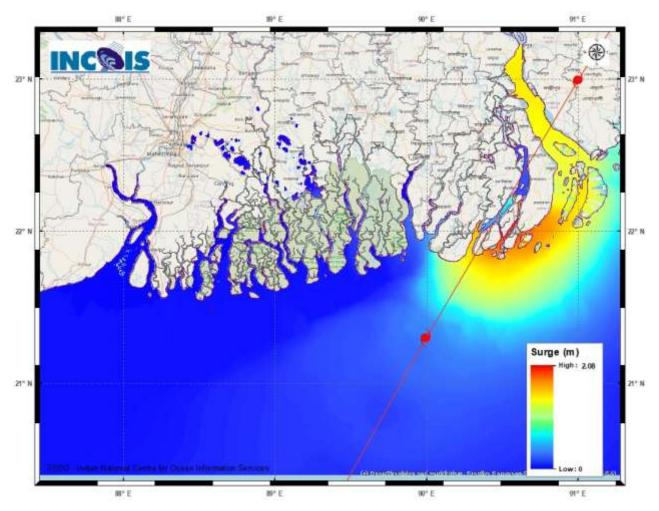






Fishermen warning graphics





Storm Surge Warning Graphics